Assessing Needs Tracy Hmielowski

Where Should We Burn? A Fire Needs Assessment for Wisconsin October 8, 2014



TPOS and Lake States Fire Science Consortia







LANDFIRE/JFSP 2014 Webinar Series



- LANDFIRE and the TPOS/Lake States Consortia offer these webinars to talk about and illustrate LANDFIRE products and processes that can support large land management and planning.
- Others: Northwest Fire Science Consortium and the Northern/Southern Rockies Fire Science Networks on YouTube/Conservation Gateway.
- Southern Fire Science series running concurrently (Sept/Nov 2014)

Today: Assessing Needs - Tracy Hmielowski, Fire Information Specialist, presents *Where should we burn? A Fire Needs Assessment for Wisconsin*.

Final in the TPOS/Lake States series

October 29: Customizing Data - Don Helmbrecht, Wildland Fire Analyst, USDA Forest Service, TEAMS Enterprise Unit, presents *Local Customization of Fuels Data on the Huron-Manistee and Hiawatha National Forests.*



Today's Agenda



Tracy L. Hmielowski

Tallgrass Prairie and Oak Savanna Fire Science Consortium

- Assessing Needs
- Bringing partners together
- Using LANDFIRE in combination with other data
- Results of Fire Needs
 Assessment for State of Wisconsin

What is a Needs Assessment?

- Determine and address needs or gaps
- Planning process to identify priorities
- Refine and improve products or outcomes

How much RX fire? And where?



Technical Team

Tracy L. Hmielowski Sarah K. Carter Hannah Spaul Volker Radeloff Paul Zedler Jack McGowan-Stinski Jed Meunier Sarah Hagen Paul Charland David Helmers

Stakeholders and Experts

Matt Zine Mary Lucas Brad Hutnick Eric Epstein Jim Smith Yari Johnson Ryan O'Connor John Wagner Rich Henderson Jay Saunders Jerry Szymaniak Randy Swaty











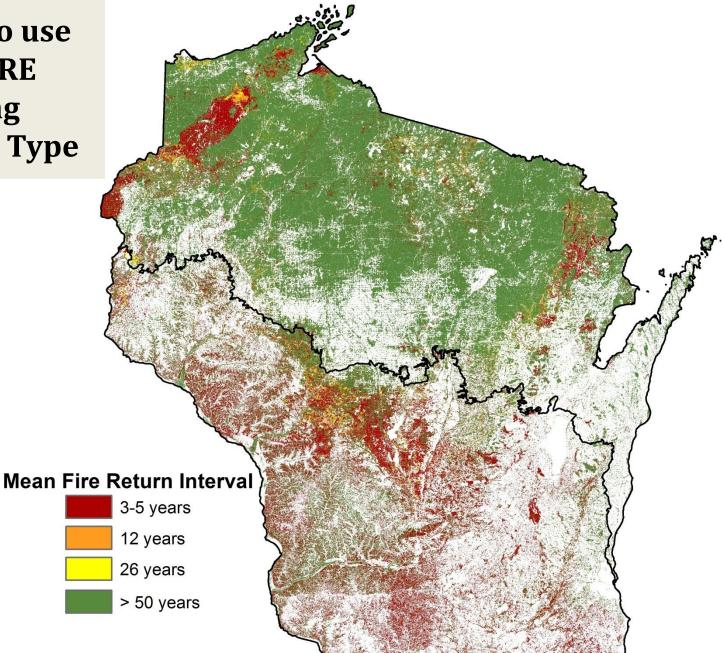








Decision to use LANDFIRE Existing Vegetation Type

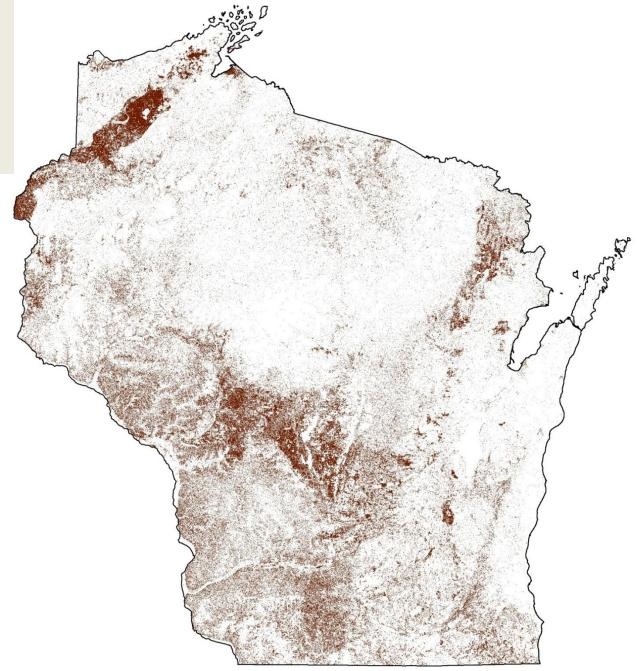


Stakeholder Input

Focus on fire-dependent communities

- Natural communities in LANDFIRE with a fire return interval
- Fire return interval < 50 years
- Broad community groups
- Include managed grasslands (e.g., pasture)

Vegetation in EVT with historical fire return interval < 50 years





Estimate of Prescribed Fire Needs



UW Arboretum

N. Fayram

J. Vogel

Estimate of Prescribed Fire Needs Breakdown by community groups

Community Group	Total Acres	Acres/year to burn	Community Group	Total Acres	Acres/year to burn
Managed			Pine-Oak		10.000
Grasslands	976,837	325,612	forest	267,614	10,293
Pine barrens	782,662	195,665	Bluff and talus	266,289	66,572
Oak forest	708,827	141,765	Oak barrens	103,004	20,601
Oak woodland	523,878	104,776	Dry prairie	35,581	11,860
Herbaceous wetlands	471,743	157,248	Oak savanna	29,739	7,435
Pine forest	291,493	24,291	Tallgrass Prairie	26,673	8,891

Estimate of Prescribed Fire Needs Breakdown by community groups

Community Group	Total Acres	Acres/year to burn	Community Group	Total Acres	Acres/year to burn
Managed			Pine-Oak		
Grasslands	976,837	325,612	forest	267,614	10,293
Pine barrens	782,662	195,665	Bluff and talus	266,289	66,572
Oak forest	708,827	141,765	Oak barrens	103,004	20,601
Oak woodland	523,878	104,776	Dry prairie	35,581	11,860
Herbaceous wetlands	471,743	157,248	Oak savanna	29,739	7,435
Pine forest	291,493	24,291	Tallgrass Prairie	26,673	8,891

Estimate of Prescribed Fire Needs

- Without managed grasslands, total acres/year = 749,397
- Includes public and private lands

Cost / Benefit Analysis can be used to identify priority areas

BENEFITS X FEASIBILITY

COST

Modified for spatial data and ecological communities

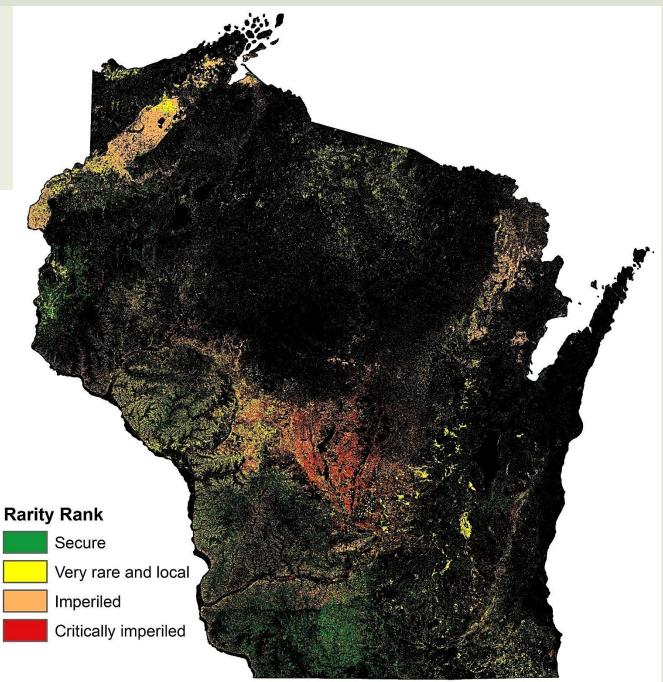
BENEFITS (weighed by rarity) X CHALLENGE

EFFORT

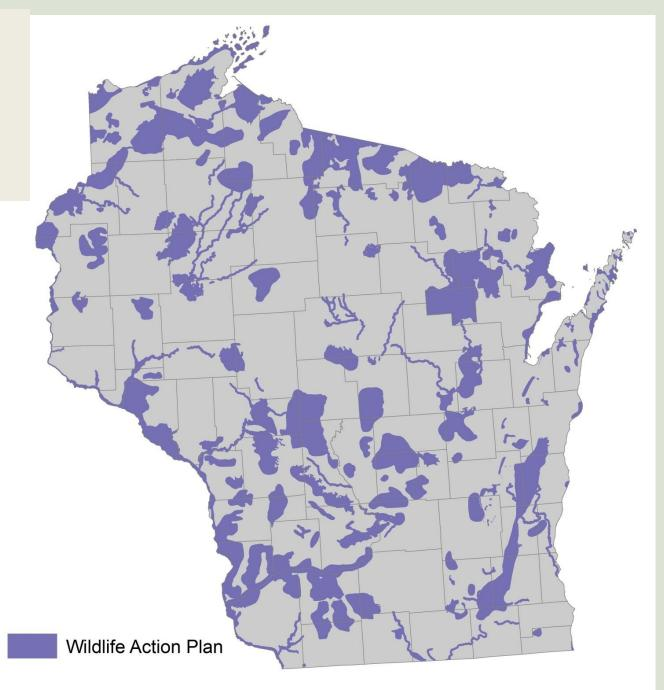
Create indices of each term

RARITY	BENEFIT	EFFORT	CHALLENGE

Rarity based on NHI rankings



Benefit Index based on Wildlife Action Plan

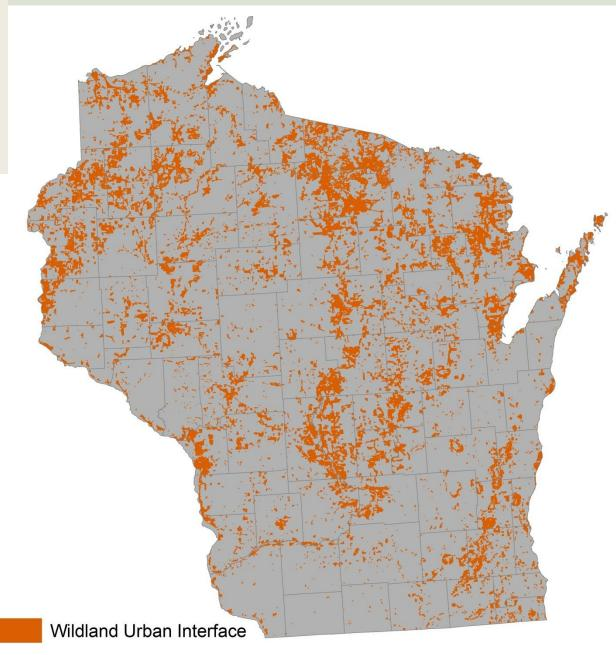


Effort Index based on fire return interval and number of patches

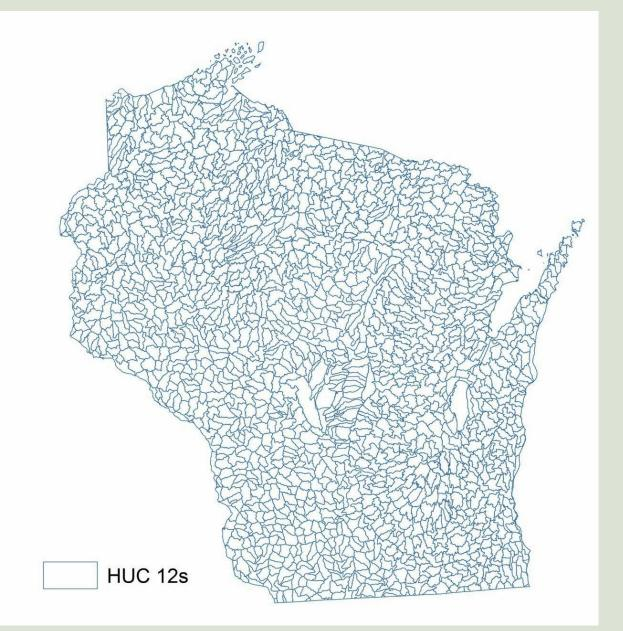


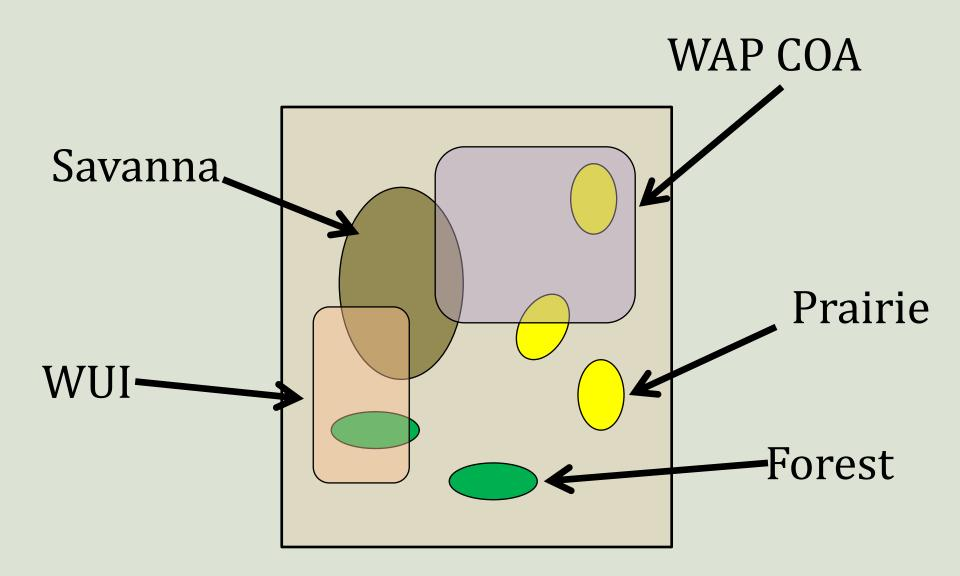
Photo: TPOS Fire Science

Challenge Index based on Wildland Urban Interface



Summary Units

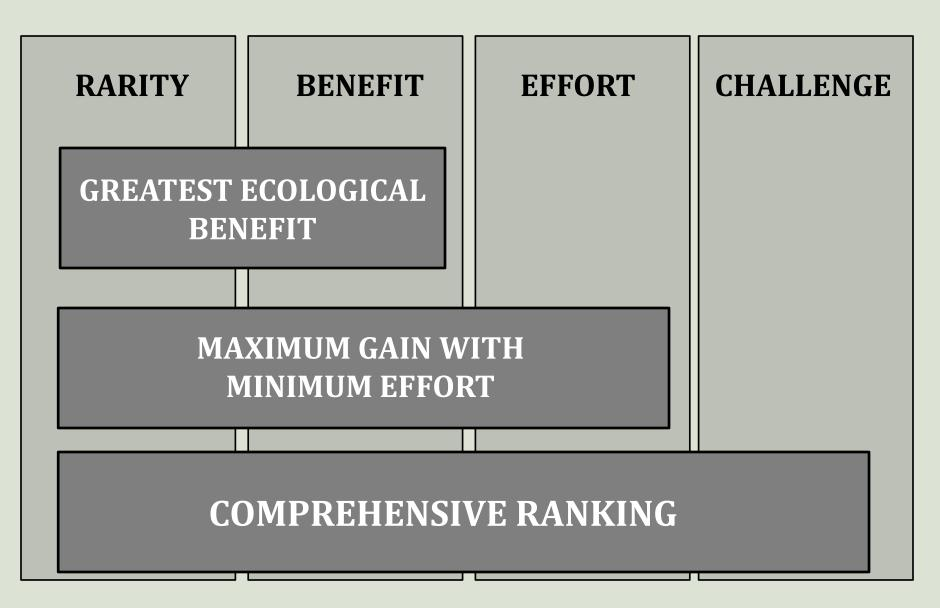




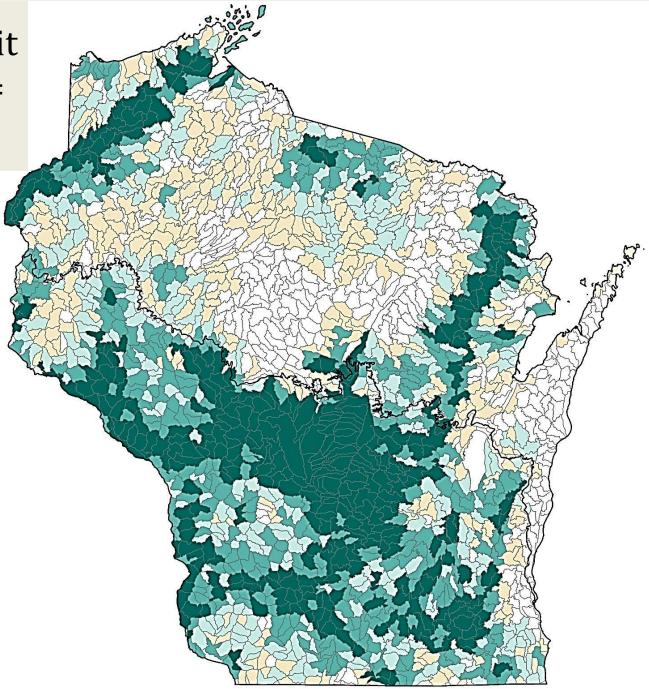
Effort index Dark colors = greater effort



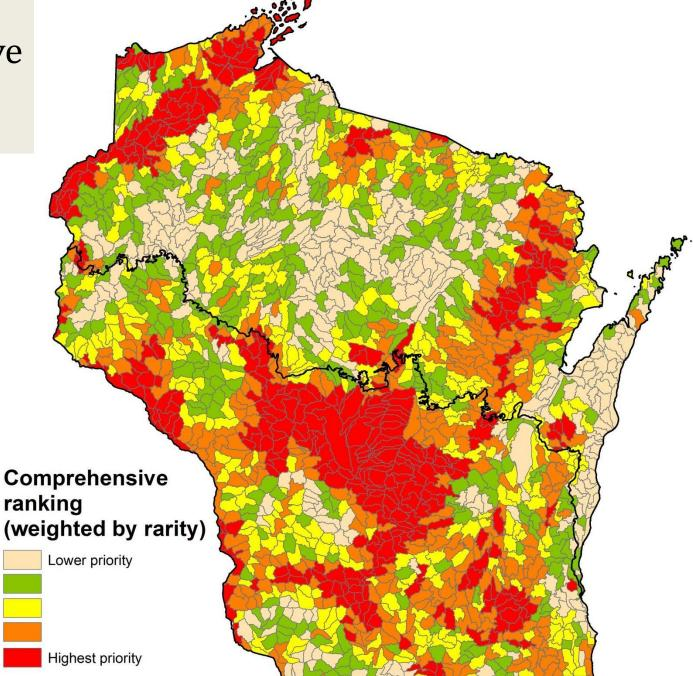
Combine indices to determine priorities



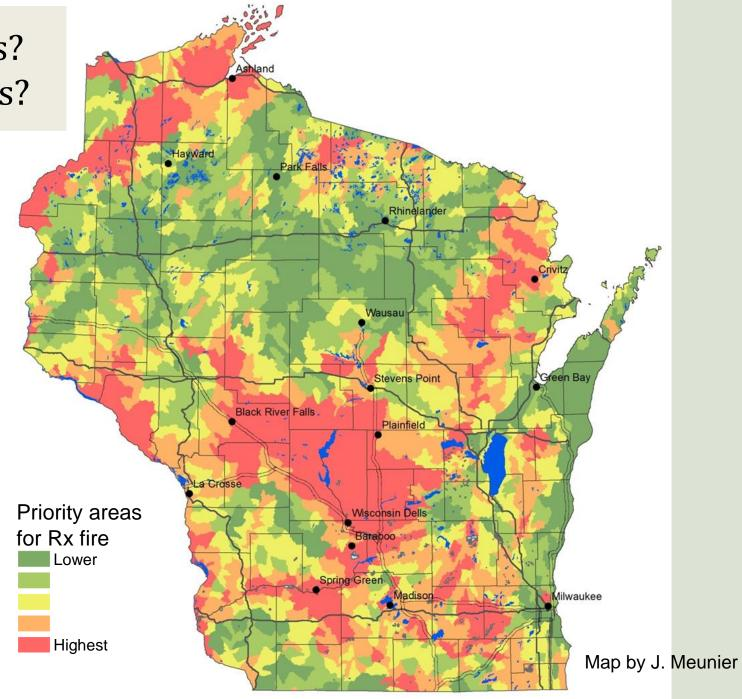
Ecological Benefit Darker shades = greater benefit



Comprehensive ranking



Questions? Comments?



Use the information "as-is"

- Baseline numbers
- Build partnerships
- Target outreach



Demonstrate the need for prescribed fire

Modify for end-user needs

• Fine scale analyses



- Expand to other states
- Adjust values for local conditions
- Add to other planning efforts

Future Plans

- Make data available
- Peer reviewed publication
- Products via TPOS Consortium

Next in the TPOS/Lake States Series

October 29: Customizing Data - Don Helmbrecht presents "Local Customization of Fuels Data on the Huron-Manistee and Hiawatha National Forests."

Off-the-shelf LANDFIRE data is intended to support broad subregional-to-regional scale strategic planning efforts but may be 3-5 years out of date at the time of application. Don will show how local knowledge and expertise can be used to update LANDFIRE data for applicability at finer scales with examples from work on the Huron-Manistee and Hiawatha National Forests.

Don is a Wildland Fire Analyst with USDA Forest Service TEAMS Enterprise Unit

LANDFIRE Online



LANDFIRE National <u>www.landfire.gov</u>



Conservation Gateway: http://nature.ly.landfire



@nature_LANDFIRE



LANDFIREvideo

Email: <u>LANDFIRE@tnc.org</u>

Questions? Comments?





Jim Smith LANDFIRE Project Lead jim_smith@tnc.org

Fire Ecologist kblankenship@tnc.org



Randy Swaty Ecologist rswaty@tnc.org



Sarah Hagen Spatial Analyst shagen@tnc.org



Jeannie Patton Communications Lead jpatton@tnc.org

LANDFIRE@tnc.org Newsletter? Just ask!

Tracy L. Hmielowski, Ph.D., Fire Information Specialist Tallgrass Prairie & Oak Savanna FS Consortium Nelson Institute for Environmental Studies University of Wisconsin, Madison 608-890-4713 thmielowski.tpos.firescience@gmail.com http://www.tposfirescience.org Jack McGowan-Stinski, Program Manager Lake States Fire Science Consortium 989-287-1734 mcgowan-stinski.1@osu.edu http://lakestatesfirescience.net lakestatesfirescience.net@gmail.com

Craig Maier, Coordinator Tallgrass Prairie & Oak Savanna FS Consortium 608-890-4713 <u>cmaier.tops.firescience@gmail.com</u> <u>http://www.tposfirescience.org</u> Twitter @prairiefiresci